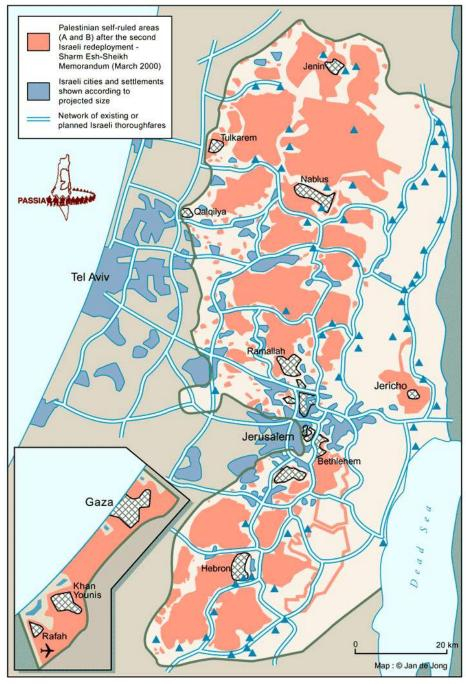
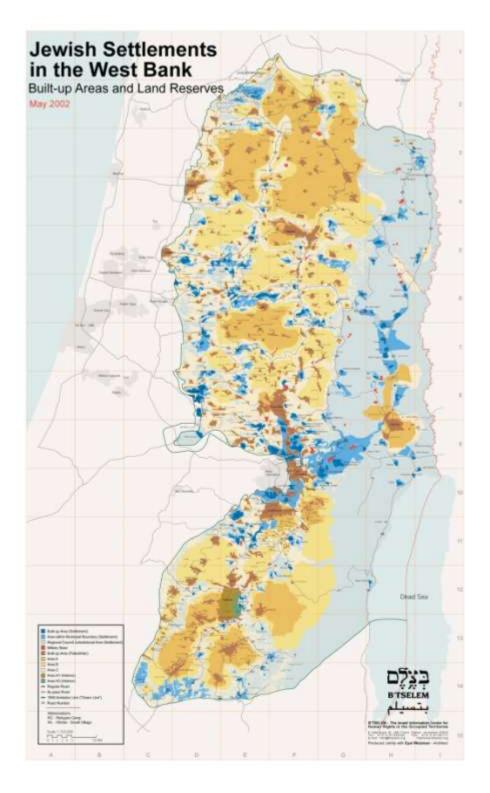
"BREAKING DOWN THE WALLS" PART III-3: MAPS



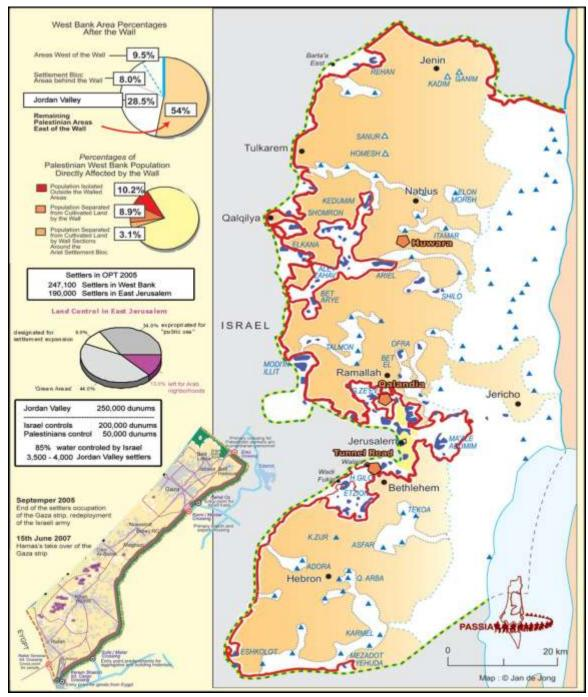


Palestinian Academic Society for the Study of International Affairs (PASSIA)

MAP 2. JEWISH SETTLEMENTS IN THE WEST BANK



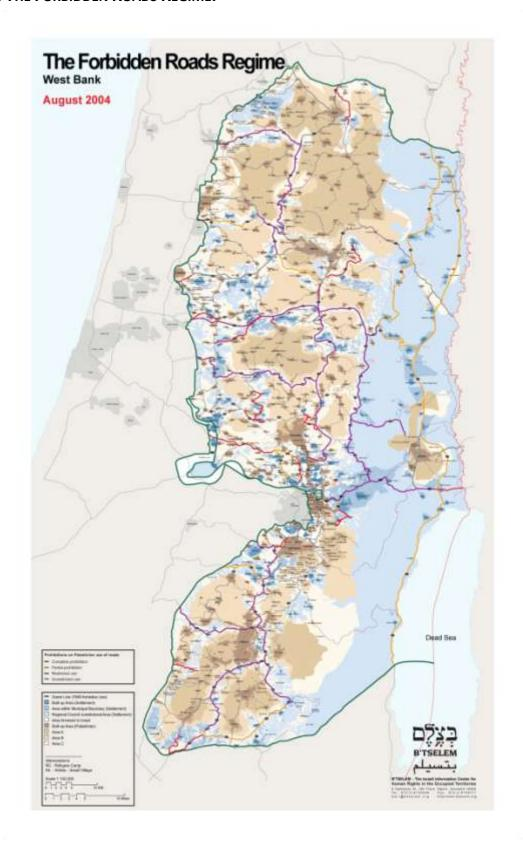
MAP 3. WEST BANK WALL - MAP 2006.



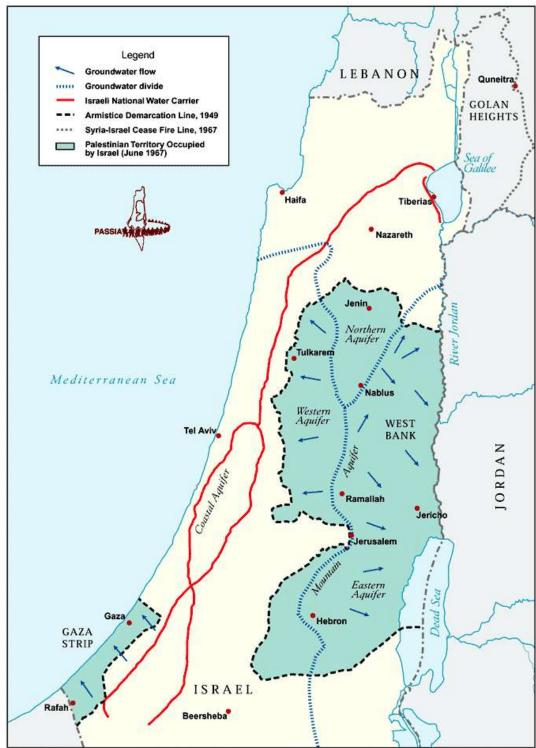
PALESTINIAN ACADEMIC SOCIETY FOR STUDY OF INTERNATIONAL AFFAIRS

PASSIA

MAP 4. THE FORBIDDEN ROADS REGIME.



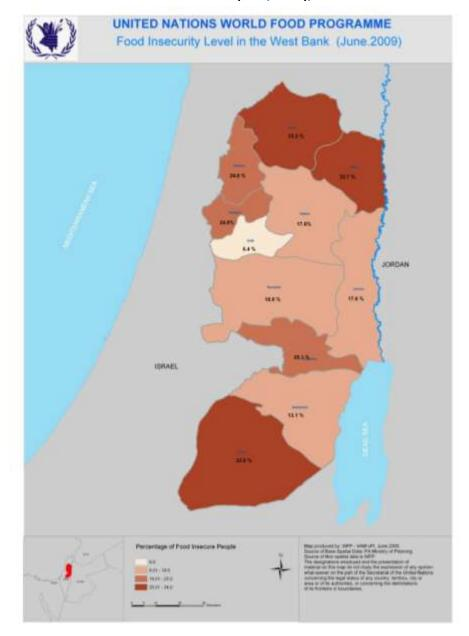
MAP 5. WATER RESOURCES



Adapted from: 'Water and War in the Middle East' Info Paper no.5 , July 1996, Centre for Policy Analysis on Palestine/ The Jerusalem Fund, Washington D.C.

Palestinian Academic Society for the Study of International Affairs (PASSIA)

MAP 6. FOOD INSECURITY LEVEL IN THE WEST BANK (JUNE, 2009), BY THE UNITED NATIONS WORLD FOOD PROGRAM.



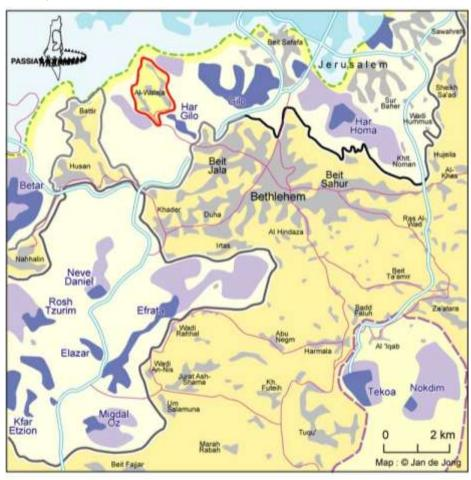
Ramallah Rafat . Kufr Akab Mukmas Kalandia Municipal limits ATAROT (IND.) Al-Jaba unilaterally extended by Israel between Al-Jib Al-Ram WEST 1967-1993 Bir BANK Nabala NEVE YA'ACOV Nabi Beit • Surik Samwil Beit Hizma Hanina PISGAT ZE'EV Biddu een Line 1949 RAMOT Beit • Shu'fat Iksa RAMAT SHU'FAT Anata Beit o Nakuba FRENCH HILL Kastal ssawiyya Kalunya Wadi Arab municipality under Jordanian rule 1950-1967 West Joz East Lifta o Jerusalem Deir O At-Tur Yassin Sheikh Ras Al-Amud Badr The " Silwan Knesset Al-Izzariyya Ein O Karim Thort Abu Dis Malha ISRAEL TALPIOT Sawahreh Beit Safafa Al-Walaja Sur PASSIA HAR HOMA Baher GILO Battir HAR HOMA Legend Israeli settlements 5 km Bethlehem Palestinian neighborhoods

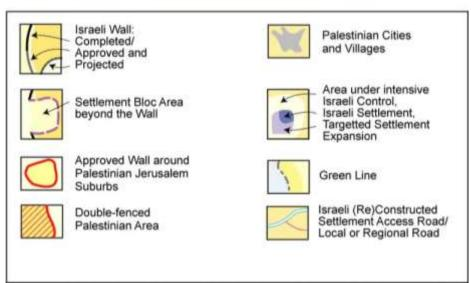
MAP 7. ISRAELI SETTLEMENTS AND PALESTINIAN NEIGHBORHOODS IN EAST JERUSALEM, 2000.

PALESTINIAN ACADEMIC SOCIETY FOR STUDY OF INTERNATIONAL AFFAIRS

PASSIA

MAP 8. THE WALL, BETHLEHEM DISTRICT - DECEMBER 2003.





PALESTINIAN ACADEMIC SOCIETY FOR STUDY OF INTERNATIONAL AFFAIRS

PASSIA